

CIRCULATION PATHS

- Provide new 2.5m wide circulatory pathways to connect with the existing concrete paths around along Tovey Drive and Rothschild Road including internal paths to access all recreational zones in the park.
- Widen existing paths along Tovey Drive and Rothschild Road by 1m to match new 2.5m wide pathways.
- 3 Provide line marked walking/ jogging track (500m approximate circuit) along perimeter pathway with distance markers every 100m.
- 4 Provide seating at regular intervals to establish rest points.

PICNIC AREA

Provide a picnic area including shelter, picnic tables, a BBQ, litter/recycling bins, bike rails and a drink fountain.

FITNESS STATION

6 Provide a fitness station in a central location along the main path including 2-3 fitness equipment catering to all ages and abilities.

MULTIPLAY COURT

Provide small line-marked multi-play court including basket ball ring as well as other line-marked court games.

POTENTIAL DOG OFF LEASH AREA

Potential to provide an enclosed dog off leash area with 1.2m high perimeter chain mesh fence and self closing access gates at key locations and drink fountain with dog bowl. Area subject to future planning processes under Council's Domestic Animal Management Plan 2018-2021.

OPEN GRASS AREAS

9 Retain large open grass spaces suitable for passive recreation and casual sporting activities. Improve the grass surface.

VEHICLE EXCLUSION FENCING

- Provide new post and rail vehicular exclusion fencing around the perimeter of the park.
- Provide 3 new maintenance vehicle access gates at corresponding vehicle crossovers locations.

LOCAL LEVEL PLAYSPACE

Provide a new local level playspace centrally within the park as a main focal point.

GENERAL LANDSCAPE WORKS

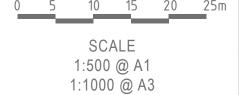
- Improve the landscape amenity of the park by providing shade canopy trees and pockets of low level vegetation.
- Provide Council standard park signage at key entrance points.
- 16 Provide small grass mounds in key locations.



Suite 2, 751 Nicholson Street,
North Carlton VIC 3054





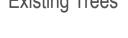


DRAWN ACLA	PROJECT NO. 1739	REV	AMENDMENTS	DATE
		Α	COUNCIL REVIEW	27.03.1
DATE	DRAWING NO.	В	COUNCIL REVIEW	17.04.1
		С	COUNCIL REVIEW	02.07.1
27 02 42	CD 01			

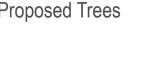


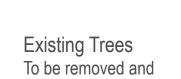










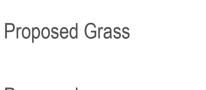


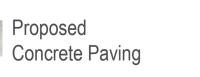
disposed off-site



www.acla.net.au



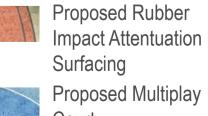






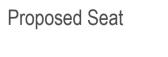












Proposed BBQ

Proposed Drink

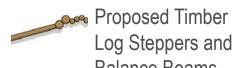
Fountain

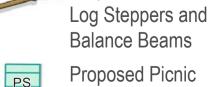


Proposed Bike Rails

Proposed Recycling Bin







Setting



CE

Edge

Proposed Play Equipment Fallzones

Wear Pad

Proposed Concrete

Proposed Rubber

CIRCULATION PATHS

1 Provide new 2.5m wide circulatory pathways including internal paths to access all recreational zones in the park.

PICNIC AREA

- **6.1** Proposed drink fountain.
- **5.2** Proposed bike rails.
- 5.3 Proposed 5m x 8m skillion roof shelter structure.
- 6.4 Proposed two accessible picnic settings.
- 5.5 Proposed litter and recycling bin enclosure.
- 5.6 Proposed accessible electric BBQ.

FITNESS STATION

6 Provide a fitness station in a central location along the main path including 2 fitness equipment catering to all ages and abilities.

MULTIPLAY COURT

7 Provide small line-marked multi-play court including basket ball ring, other line-marked court games, as well as bike rails and social seating.

LOCAL LEVEL PLAYSPACE

- Proposed 'Montgomery' combination play unit by Adventure +.
- 13.2 Proposed double Community Swing by Adventure +.
- 13.3 Proposed Carol Cow Rocker by Adventure +.
- 13.4 Proposed Sally the Sheep Rocker Ride by Adventure +.
- Proposed 25m long 'Flyway 25' dual flying fox by Adventure +.
- 13.6 Proposed 2.5m high basket swing by Adventure +.
- 13.7 Proposed cubby.
- 13.8 Proposed timber hardwood balance beams.
- 13.9 Proposed Spring Rocker by Adventure +.
- (3.10) Proposed rock stepping trails.
- (3.11) Proposed log round steppers.
- Proposed square timber platform seat with tree cut-out.



Landscape Architecture & Design Suite 2, 751 Nicholson Street,



