


Master Plan Dixon Field, Gisborne

27 July 2022



Contents

1.	Introduction1	
	Background & Project Purpose1	
	Facilities at Dixon Field 1	
2.	Site Analysis	
	Existing Conditions	
	Site Observations	
	Statutory Planning6	
	History7	,
3.	Background Documents8	
	Macedon Ranges Strategic Context 8	\$
	Strategic Context Other11	l
4.	Population and Demographic Characteristics12)
5.	Community Survey14	ŀ
6.	Issues and Opportunities17	,
7.	Long Term Master Plan (20+ years)18	\$
8.	Indicative Implementation19)





. . . .



1. Introduction

Background & Project Purpose

Dixon Field is a multi-purpose open space and recreation reserve located centrally in Gisborne bordered by Jacksons Creek, the Macedon Ranges Council Gisborne Offices and Robertson Street.

Dixon Field is currently home to the following tenant sporting clubs:

- Gisborne Soccer Club
- Gisborne Tennis Club
- Macedon Ranges Croquet Club
- Gisborne Cricket Club
- Gisborne Little Athletics Club

Dixon Field has an emergency services helipad on the eastern side of the reserve.

The reserve also caters for a large number of casual users including walkers, runners, dog walkers and casual sporting use.

Macedon Ranges Shire Council ('Council') is land owner and manager of the reserve.

Facilities at Dixon Field

- Two pavilions with multiple change rooms, canteen, umpires rooms
- 4-5 soccer pitches (depending on configuration and size)
- · Sportsground lighting for main soccer pitch with limited training lights
- One synthetic cricket pitch
- Eight synthetic grass tennis courts (all with lighting) and pavilion
- Croquet green and pavilion
- 100m synthetic grass athletics track
- Synthetic rubber long jump run ups
- Two discuss/shotput cages
- Storage facilities
- Helipad
- Walking tracks

The purpose of the master plan is to provide direction for future improvements to Dixon Field, including possible staging and indicative capital costs. It is envisaged that the master plan will be implemented over a 20 year period given the costs involved. It is expected that changing circumstances, opportunities and further investigations will result in some changes to the detail but not to the overall direction of the plan.



There are a number of key issues to be considered in developing the master plan, including – but not limited to:

- Consideration of soccer club improvement priorities and a critical assessment of likely future needs. Consideration may be given to a synthetic soccer pitch, additional sportsground lighting and associated facilities.
- Future of tennis provision within Dixon Field and the broader Gisborne area including consideration of provision for Bullengarook, New Gisborne and Gisborne tennis clubs.
- Consideration of croquet provision within Dixon Field and likely future needs.
- Consideration of Little Athletics facilities including determination of future requirements.
- Consideration of shared use facilities.
- Assessment of car parking needs.
- Assessment of and consideration of non-sporting club usage.
- Consideration of opportunities for linkages to other significant open space areas in Gisborne.



Study area



2. Site Analysis

Existing Conditions



Site Observations



Croquet club along gravel road



8 x tennis courts





Playground in central location between tennis courts and fields



Gisborne Soccer Club pavilion and field



Track and field facilities



Helipad location next to soccer field



Gisborne Soccer club rooms



Soccer bench on wheels



Shotput throwing cages



Council Gisborne office





Water tank next to Croquet Club



Revegetated area along Jacksons Creek



Jacksons Creek



Bird hide located along board walk in wetland



Council entrance from Robertson Street



Existing portion of path along Jacksons Creek



Wetland area

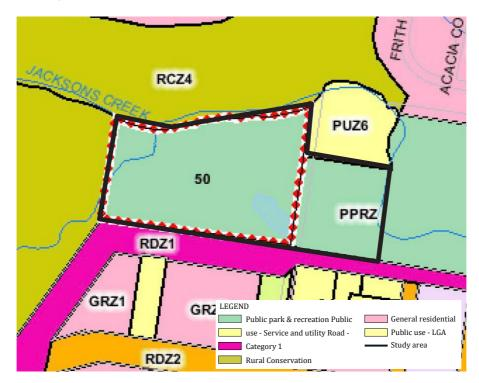


Dixon field signage off Robertson Street



Statutory Planning

The land within the Study Area is zoned PPRZ (Public park and recreation). It is primarily bordered on the north by land zoned for rural conservation, apart from the area occupied by the Council offices.



Land Use Planning Zones (Source: Planning Maps Online) Planning Scheme Zones around Dixon Field

Planning Overlays (Source: Melbourne Water / GHD) Flood affected areas around Dixon Field





History

The original inhabitants and traditional land owners of the Gisborne region are the Wurundjeri Woi Wurrung people, with European settlement commencing in the area from 1837.

Today Gisborne is the largest township in the Macedon Ranges and is located within a commutable distance to the Melbourne CBD - approximately 45-minute drive along the Calder Freeway or a 50 minute train ride on the Bendigo Line.

Dixon Field was freehold land purchased by the Shire of Gisborne from the Dixon family in the early 1980's for use as an active recreation reserve.

The Gisborne Botanic Gardens neighbours Dixon Field to the east, and is accessible by a footbridge over Jackson Creek. Opened in 1991, it is home to flora and fauna, and provides seating and walking paths.




Historic Map of Gisborne, 1856 (source: State Library of Victoria)



3. Background Documents

Macedon Ranges Strategic Context




Council Plan 2021–2031

- Strategic objectives:
 - Connecting communities
 - Healthy environment, healthy people
 - Business and tourism
 - Deliver strong and reliable government

Sport and Active Recreation Strategy 2018-2028

- Support development of Dixon Field as a Regional soccer venue, however a synthetic soccer pitch is not recommended given high capital costs, ongoing maintenance requirements and anticipated levels of demand.
- Support upgrade/resurfacing and lighting at Gisborne Tennis Clubhaving regard to broader demand assessment.
- Confirm priorities for Little Athletics facilities, including possible upgrade to 100m track (i.e. synthetic replacement or grass - to be determined).
- Acknowledge proposed renovations to the existing old pavilion to improve change room provision.
- · Confirm priorities for possible Croquet facility improvements.





Climate Change Action Plan, 2017

- Council is committed to achieving zero net emissions by 2030.
- The master plan supports sustainable development principles, including Water Sensitive Urban Design (WSUD).
- Detailed designs for individual improvement projects will need to consider initiatives to support Council's target of zero net emissions by 2030.



Macedon Ranges





Open Space Strategy 2013

- Maximise opportunities for sporting field provision within Dixon Field.
- Improve the Jacksons Creek corridor for recreational use and protection of environmental values.
- Compliment proposed improvements to the Gisborne Botanic Gardens primarily effective linkages and connections.
- Note: Council is undertaking a review and developing a new Open Space Strategy in 2022. The Open Space Strategy review will not impact the Dixon Field Master Plan.

Macedon Ranges Regional Sports Precinct

- There is a shortage of sporting fields in Gisborne, New Gisborne and the surrounding areas maximise opportunities for sports field provision at Dixon Field, primarily for soccer and cricket.
- Review demand for tennis at Dixon Field and/or Regional Sports Precinct.





Walking and Cycling Strategy 2014

- Support extension of the existing off-road shared trail along Jacksons Creek through Dixon Field and connecting to residential areas to the north-west of the reserve.
- Ensure an appropriate network of paths and trails within Dixon Field.
- Minimum standard for shared paths is 2.5m wide concrete (preferred).
- · Ensure adequate support facilities, including consideration of
 - Bike racks
 - Seating
 - Shade
 - Shelter
- Drinking water
- Dog litter bags
- Signage




Gisborne Botanic Gardens Master Plan 2017

 Consider opportunities to improve the interfaces - including connections and linkages - between the Botanic Gardens and Dixon Field.







Municipal Emergency Management Plan 2020

• No reference to Dixon Field or existing helipad.

The Macedon Ranges Strategic Environmental

For Council-managed Waterway Reserves in the Port Phillip and Westernport Catchment

GSW

Works Plan

Prepared by Geordie S Consultant Ecologist B. Nat. Res. Mgmt (Ilor

s): M. Env

Macedon Ranges Strategic Environmental Works Plan

- For Council managed waterway reserves in the Port Phillip and Westernport Catchment
- Dixon Field is adjacent to the Jacksons Creek A catchment area identified in the plan.



• Lighting provision to be reviewed having regard to the preferred playing field layout determined as part of this master plan.

Sustainable Buildings Policy 2021

- This policy applies to and includes provisions for all new Council building projects, asset renewal, extensions to existing facilities, building maintenance works and demolition.
- All new Council building projects, asset renewal, extensions, building maintenance works and demolition must comply with the minimum requirements set out in Table 1 in the Sustainable Buildings Policy.





Strategic Context Other

Football Federation Victoria (FFV) State Facilities Strategy to 2026

- Explore options for additional soccer pitch provision, including possible synthetic surface.
- · Ensure adequate support amenities and facilities.

Tennis Australia National Tennis Facility Planning and Development Guide 2018

• Ensure existing and proposed tennis facilities maximise opportunities for club sustainability, participation and broad community use.

Croquet Victoria Growing Croquet Facilities Infrastructure Planning Project 2020-2030

• In consultation with the club, consider options for possible relocation to an alternative site (e.g. Golf Club). If not supported, then consider facility upgrade requirements, in particular accessible toilet and pavilion facilities. Options to share facilities with other sports or existing facilities to be considered (e.g. tennis).

Victorian Cricket Infrastructure Strategy 2018-2028

- Master plan to consider opportunities to maximise playing field layout to support cricket (shared with soccer).
- Pavilion and amenities to support multi-use and Universal Design.

Little Athletics Victoria – Strategic Plan

• Ensure existing and proposed athletics facilities maximise opportunities for club sustainability, participation and broad community use.

Active Victoria: a strategic framework for sport and recreation in Victoria 2017-2021

• Master plan improvements to focus on maximising the use of existing infrastructure; increasing capacity and supporting a range of active and passive recreation opportunities.





4. Population and Demographic Characteristics

The following information has been sourced from:

Source: https://forecast.id.com.au/macedon-ranges

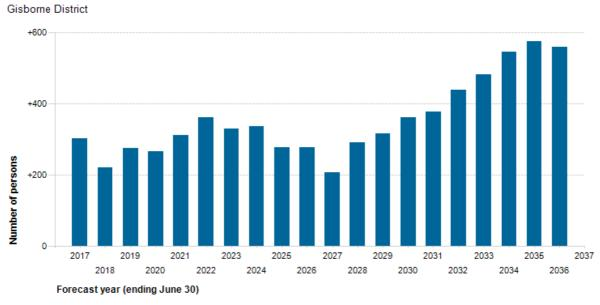
Source: <u>https://profile.id.com.au/macedon-ranges/home</u>

and are based on 2016 Census information data.

Population Change

The Macedon Ranges Shire population forecast for 2022 is 51,907 persons, and is forecast to grow to 65,405 by 2036. A large proportion of all population growth across the Shire is projected to occur in the Gisborne District (i.e. 7,109 people or approximately 42% of the Shire total).

The greatest population change for Gisborne District is forecast for the period from 2032 to 2036, which is expected to have a net increase of 2,604 people.



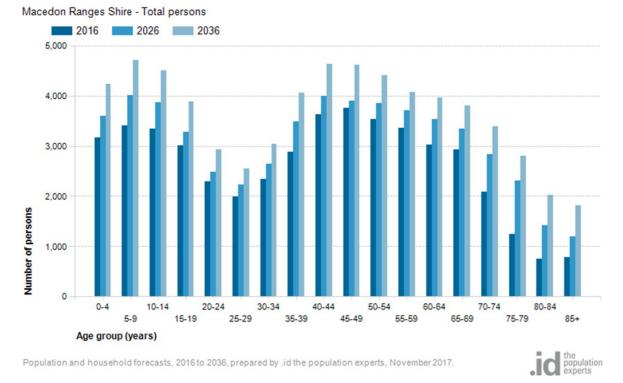
Forecast population change

Population and household forecasts, 2016 to 2036, prepared by .id the population experts, November 2017

the population experts

In 2016, the dominant age group for persons in Gisborne District was ages 5 to 9 years, which accounted for around 8.0% of the total population. This is expected to continue through to 2026 with an expected increase of an additional 300 people in this age group, accounting for approximately 8.4% of the total population. The largest 5 year age group in 2026 will be those aged 5 to 9 years, with a total of 1,364 persons.





Forecast age structure - 5 year age groups

At a Shire-wide level, the median age of residents is approximately 42 years. Almost twenty-one percent (21%) are aged between 0-14 years and 17% are aged 65 years and over. However, the proportion of those aged 65 years and over is expected to increase to over 20% by 2026.

The ageing profile of the community will influence leisure participation demands. Opportunities for participation in tennis and croquet can be expected to increase as the community ages. However, whilst demand for participation in traditional formal sports can be expected to experience growth associated with population increases, demand for informal, non-club based leisure opportunities can also be expected to increase associated with the physical activity participation preferences of an ageing community (e.g. including walking and social gathering).

The collective impact from sustained population growth and forecast growth to 2036 will increase demand for access to existing open space and sporting facilities provided at Dixon Field.





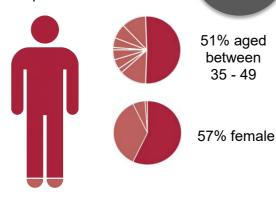
5. Community Survey

Sample size:

108 people

Respondent Profile

97% of respondents have used Dixon Field in the past 12 months



Respondent Make Up







59% non members

21% Gisborne Soccer Club

11% Gisborne **Tennis Club**



Athletics



4%

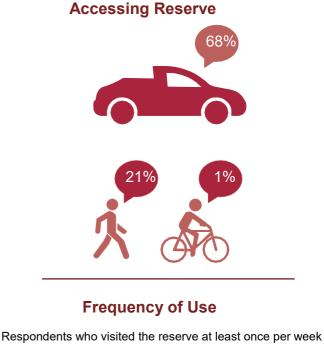
Gisborne

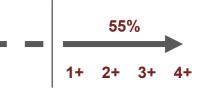
Most Popular Mode of

5% Gisborne Little Cricket Club

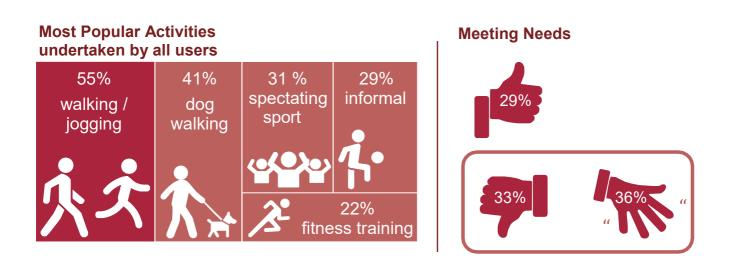


Shire Map Lancefield Woodend Mt Macedon Macedon New Gisborne Riddells Creek Gisborne Bullengarook 76% of responses came from Gisborne residents Melton Sunbury









Suggestions to meet needs - approximately 10% of respondents suggested each



additional toilets for clubs



new playground facilities



improve field drainage




improve tennis courts and clubrooms

Other suggestions to meet needs - approximately 5% of respondents suggested each



improve clubrooms



improve field lighting



establish BMX track

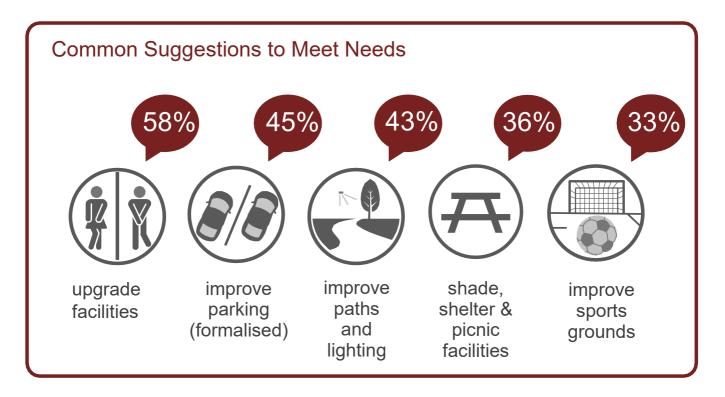


enclosed dog park



develop full athletics track





Additional Consultation

In addition to the broad Community Survey, consultation activities were also undertaken with a range of key stakeholders to help identify the initial Issues and Opportunities outlined in this document. Meetings, telephone interviews and email exchanges were conducted with the following groups:

- MRSC staff workshop.
- Gisborne Little Athletics.
- Gisborne Soccer Club.
- Macedon Ranges Croquet Club.
- Gisborne Tennis Club.
- Gisborne Cricket Club.
- Central Highlands Cricket Victoria & Gisborne & District Cricket Association.
- Gisborne Football & Netball Club.
- Macedon Ranges Tennis Association.
- Ambulance Victoria (AV) Team Manager Gisborne.
- Gisborne CFA Captain Gisborne Fire Brigade.
- Gisborne SES Deputy Controller Operations, Gisborne.
- Gisborne Police.
- CASA (Civil Aviation Safety Authority).



6. Issues and Opportunities

The following is a summary of issues and opportunities identified during the preliminary consultation and site investigation phase.



Overall

- Increase walking and cycling connectivity.
- Encourage multi-use recreation and community facilities.
- Maximise opportunities for sporting field provision within Dixon Field.
- · Improve environmental outcomes at the site through use of best practice sustainable design and enhancement of the site's natural values. Maximise sustainable design features in detailed designs for individual improvement projects.
- Detailed designs for individual projects to consider geotechnical requirements.

Tennis:

 Council recently completed structural improvement works to Courts 1&2. resurfacing Courts 3&4 and lighting installation on Courts 7&8. Additional spectator seating and path connections may be needed to enhance the amenity of the tennis facilities.



- 3 There is potential for a new shared use pavilion facility to service the tennis and croquet clubs.
- Potential for Dixon Field to be enhanced to provide the south of the Shire with higher standard tennis facilities taking into consideration issues of a number of existing smaller clubs (eg. Bullengarook and New Gisborne) in



the long term. Any additional courts at Dixon Field would be dependent upon no nett increase in the number of club competition courts in the Gisborne area (i.e. relocation of courts). Cricket:

- 5 Dixon Field is used primarily as an overflow venue for cricket, particularly juniors and lower grade senior levels. A minimum of two ovals/ pitches are required. The ability to establish full size (senior) pitches is constrained by existing vegetation, helipad and road infrastructure.
- 6 Additional shade, shelter and seating is required to service the playing fields.
- Consideration could be given to a new public toilet / shelter facility to service the eastern playing fields and general recreational use. Croquet:
- 8 Potential relocation of the Croquet Club to an alternative location has been considered (e.g. to Gisborne Golf Club), however the benefits of remaining at Dixon Field outweigh potential benefits from possible relocation - specifically the opportunity to maximise shared use facilities (i.e. tennis / croquet pavilion); maximise use of existing infrastructure (i.e. existing croquet courts); accessibility (i.e. proximity/location within central Gisborne); well established existing use and ongoing club sustainability (including evidence of recent membership growth). It is acknowledged that the existing croquet clubroom lacks toilet facilities and provides limited social space for users. The tennis club clubroom is similarly inadequate, therefore an opportunity exists to explore options for a

Draft Master Plan - Dixon Field Gisborne

new shared use pavilion to service the needs of both user groups and consolidate existing infrastructure within Dixon Field.

participation needs.

Soccer:

- Regional soccer venue in the Macedon Ranges.
- infrastructure.
- community facility.

Little Athletics:

- flexibility for soccer and could be removed.
- renewal.

Other:

- and enhancement of environmental values.
- shade and shelter where appropriate).
- stormwater treatment area.
- current concrete pad into grass landing pad.
- playing field irrigation.
- infrastructure.

9 There is demand for access to an additional croquet court with grass species that remains playable year-round to service current and future

O Current issues include poor field drainage, excess wear and tear, lack of lighting and high demand for soccer fields. Dixon Field is considered a

Opportunity to explore optimal field configuration, for high use demand. Field configuration is constrained by existing vegetation, helipad and

2 Improve sports lighting options to allow training use of other playing fields (i.e. spread wear from main soccer pitch) while maximising energy efficiency and flexibility for different lighting conditions and uses.

Support the proposed future Stage 3 Pavilion extension for new social/

A Existing concrete track edging is considered a safety issue, restricts

The existing 120m synthetic section of track requires replacement /

One existing jumping pit and run-up requires replacement/renewal.

Improve the Jacksons Creek corridor for recreational use and protection

(B) Improve walking paths and trails, including along Jacksons Creek.

Ensure adequate support amenities and facilities (including seating,

 ${f 20}$ Subject to more extensive investigation, enhance the existing wetland /

21 The location of the existing Helipad restricts use for playing fields. Consider options for possible relocation within Dixon Field, or convert

22 Incorporate additional water storage and pump infrastructure to support

A Existing road access and car parking requires formalisation to improve capacity, safety and circulation. Consideration of shared/ overflow carparking opportunities between Dixon Field and the Civic precinct at peak usage times to maximise advantage of both sites. Maximise permeability and / or treat stormwater runoff through WSUD

7. Long Term Master Plan (20+ years)



Component A

- A1 New shelter, BBQ, toilets and storage
- A2 New connecting path
- A3 Jacksons Creek revegetation
- A4 New reserve signage (throughout)
- A5 Realign gravel car parking

Component B

B1 - Potential location for relocated helipad

Macedon Ranges Shire Counci

- B2 New water tank and shed
- B3 Pitch 2 & oval 2 improvements including shelters, LED lights, scoreboard, behind the goal safety netting, seating and C2 - New tennis courts (9 & 10, 11 & 12)

junior cricket pitch B4 - New 5-a-side pitches with synthetic grass and fencing, option for future LED lighting.

B5 - Landscaping to Component B areas

Component C

C1 - New shared clubhouse for tennis & croquet

C3 - Sheltered seating and path

- improvements around tennis courts
- C4 New playground

Component D

- D1 Social facility extension
- D2 Landscaping to Component D areas

Draft Master Plan - Dixon Field Gisborne

Component E

E1 - Circuit road

Component F

F1 - Pitch 3 for junior cricket and junior soccer

F2 - Pitch 1 improvements to playing surface, lighting (LED), turf, drainage and irrigation, as well as removal of athletics track concrete edge strip and installation of behind the goal safety

netting. Improvements to athletics track & field facilities including new synthetic straight section, jumping pits, throwing cages and alternate on-field athletics track line marking reference points. NB: as part of oval reconstruction works explore options to move facilities closer to the main pavilion.

F3 - New carpark



- ⊕ Proposed/ existing light (LED)
- 0 Proposed seat
- Proposed spectator stands
- Proposed electrical cabinet

Component G G1 - New croquet green G2 - Undertake environmental assessment and feasibility of wetlands enhancement, considering the replacement of the former board walk. G3 - Investigate potential additional off-street parking G4 - Re-vegetation within reserve G5 - New circuit path

8. Indicative Implementation

Many of the items in the Master Plan are either related or rely on other items to be implemented first. Items can be packaged to provide for more attractive funding opportunities. Indicative component packages and order have been developed that may change depending on circumstances.

The implementation of this plan (and therefore the priority of each component) is dependent on the provision of funding to undertake the works. Opportunities for funding may include but are not limited to Council Budget processes, State and Federal Government Sport and Recreation grants, and community environment grants.

To support Council's commitment to achieve zero net emissions by 2030, any future developments should ensure sustainable design features are included.

All items in the table below are subject to detailed design.

COMPONENT	ITEM	INDICATIVE COST
Component A		
A1	New shelter, BBQ, toilets and storage.	\$385,000
A2	Establish a new formal path connection from the proposed new shelter/toilets to the existing sports pavilion.	\$110,000
A3	Jacksons Creek revegetation including staged removal of poplar trees and other woody weeds. Investigate installation of viewing platform.	\$110,000
A4	Reserve signage including entrance, wayfinding and interpretive signage where appropriate.	\$33,000
A5	Realign gravel car parking to service new shelter.	\$55,000
A6	Preliminary planning and detailed design for future works including soil tests where required.	\$165,000
	subtotal	\$858,000
Component B		
B1	Relocate helipad including access road and improved access and car parking.	\$275,000
B2	New storage shed and additional water tank.	\$110,000
В3	Pitch 2 & oval 2 development, including new surface, drainage, irrigation, LED lights, behind the goal safety netting and other supporting infrastructure.	\$1,100,000
B4	2x fenced 5-a-side pitches on artificial grass (approx. 30m x 18.5m). (Option for future LED lighting not costed).	\$255,000
B5	Landscaping to Component B areas	\$22,000
	subtotal	\$1,762,000

COMPONENT	ITEM	INDICATIVE COST
Component C		
C1	Shared tennis and croquet clubhouse. Detailed design to include measures for detention and/or treatment of runoff.	\$1,155,000
C2	Two new tennis courts.	\$176,000
C3	Allowance for path improvements and sheltered seating around tennis courts.	\$132,000
C4	New playground	\$55,000
	subtotal	\$1,518,000
Component D		
D1	Multi-purpose social facility extension and surrounds and car parking. Detailed design to include measures for detention and/or treatment of runoff.	\$880,000
D2	Landscaping to Component D areas	\$22,000
	subtotal	\$902,000
Component E	subtotal	\$902,000
Component E E1	Circuit road through site, including parking, landscaping and with controlled gate access in front of proposed tennis/ croquet clubhouse. Gate closed when croquet operating mid-week. Maximise permeability and / or treat storm water runoff through WSUD infrastructure where appropriate as part of detailed design considerations.	\$902,000 \$820,000



COMPONENT	ITEM	INDICATIVE COST
Component F		
F1	Pitch 3 and Oval 1 improvements including Junior soccer pitch approx. 70 x 55m and Junior cricket oval approx. 40m radius with synthetic pitch.	\$660,000
F2	Pitch 1 improvements to playing surface, lighting (LED), turf, drainage and irrigation, as well as removal of athletics track concrete edge strip and installation of behind the goal safety netting. Improvements to athletics track & field including new synthetic straight section, jumping pits, throwing cages and alternate on-field athletic track line marking reference points. NB: as part of oval reconstruction works explore options to move facilities closer to the main pavilion.	\$825,000
F3	Triangular carpark adjacent to tennis courts, including landscaping. Detailed design to include measures for detention and/or treatment of runoff.	\$242,000
	subtotal	\$1,727,000
Component G		
G1	Additional croquet green	\$165,000
G2	Undertake environmental assessment and feasibility of wetlands enhancement.	\$33,000
G3	Construct new angle parking off Bacchus Marsh - Gisborne Road. Maximise permeability and / or treat storm water runoff through WSUD infrastructure where appropriate as part of detailed	\$330,000
	design considerations.	
G4		\$220,000
G4 G5	design considerations.	\$220,000 \$440,000
	design considerations. Additional re-vegetation allowance Circuit Path allowance. Any path lighting along Jacksons Creek to be LED, and on timers so that	

COMPONENT	ITEM	INDICATIVE COST
Component F		
F1	Pitch 3 and Oval 1 improvements including Junior soccer pitch approx. 70 x 55m and Junior cricket oval approx. 40m radius with synthetic pitch.	\$660,000
F2	Pitch 1 improvements to playing surface, lighting (LED), turf, drainage and irrigation, as well as removal of athletics track concrete edge strip and installation of behind the goal safety netting. Improvements to athletics track & field including new synthetic straight section, jumping pits, throwing cages and alternate on-field athletic track line marking reference points. NB: as part of oval reconstruction works explore options to move facilities closer to the main pavilion.	\$825,000
F3	Triangular carpark adjacent to tennis courts, including landscaping. Detailed design to include measures for detention and/or treatment of runoff.	\$242,000
	subtotal	\$1,727,000
Component G		
G1	Additional croquet green	\$165,000
G2	Undertake environmental assessment and feasibility of wetlands enhancement.	\$33,000
G3	Construct new angle parking off Bacchus Marsh - Gisborne Road. Maximise permeability and / or treat storm water runoff through WSUD infrastructure where appropriate as part of detailed	\$330,000
	design considerations.	
G4		\$220,000
G4 G5	design considerations.	\$220,000 \$440,000
	design considerations. Additional re-vegetation allowance Circuit Path allowance. Any path lighting along Jacksons Creek to be LED, and on timers so that	

