CONTENTS:

Drawing Number

PLA594-L01 Vision, Contents & Context Plan

PLA594-L02 Overall Infrastructure Master Plan

PLA594-L03 Stanley Park IMP - West

PLA594-L04 Stanley Park IMP - East

PLA594-L05 Enlargement - Recreation Area Concept

MASTER PLAN VISION

The Stanley Park Infrastructure Master Plan (IMP) aims to balance the public recreation values of the Park whilst preserving the Park's ecological and biodiversity values.

Implementation of the Master Plan will achieve the following objectives.

- 1. Protect and enhance the ecological values and biodiversity of Stanley Park.
- 2. Maintain passive recreation opportunities at Stanley Park while protecting native vegetation and creek values by consolidating the 'footprint' of recreation activities, car parking and associated management regimes (grass mowing).


The Stanley Park IMP proposes to improve recreational infrastructure and facilities in the north-east corner of the site. All new infrastructure is proposed within the footprint of the existing, disturbed area. The suggested design of this area includes seats, picnic settings, a shelter and drinking fountain. The location of this area for families and children near the existing toilets allows access to amenities and also allows for all abilities access (via concrete paths).

Proposed fencing and boardwalk infrastructure creates a safer experience for park visitors with improved visual amenity, while protecting native vegetation and other biodiversity values.

In addition the Stanley Park IMP proposes to create maintenance buffer zones to control and ease concerns of bushfire risk, planting and or fencing to guide access as well as pedestrian gates to allow closure during times of high bushfire or other risks such as severe storms.

The Stanley Park IMP explores educational opportunities such as interpretive signage to further enhance visitors' understanding of the values of Stanley Park.

All projects are subject to funding.



CLIENT ISSUE

Notes

- 1. This drawing is a Master Plan and is conceptual only and not for construction.
- This Master Plan is based on aerial photography sourced from Nearmap, GIS data and the EMP (refer below). The location and alignment of paths, water courses, trees, planting and grassed areas and other site features is indicative.
- 3. This Master Plan should be read in conjunction with the *Environmental Management Plan Stanley Park, Mt Macedon* (EMP) prepared by GSW Ecological Consulting in May 2023.

 4. All permits and approvals from relevant Authorities shall be sought and secured prior to

any works on site. Works should be in accordance

5. Implementation of this plan is dependent on funding sought by MRSC and partner agencies.

with the recommendations of the EMP.



ient / Project

Macedon Ranges Shire Council

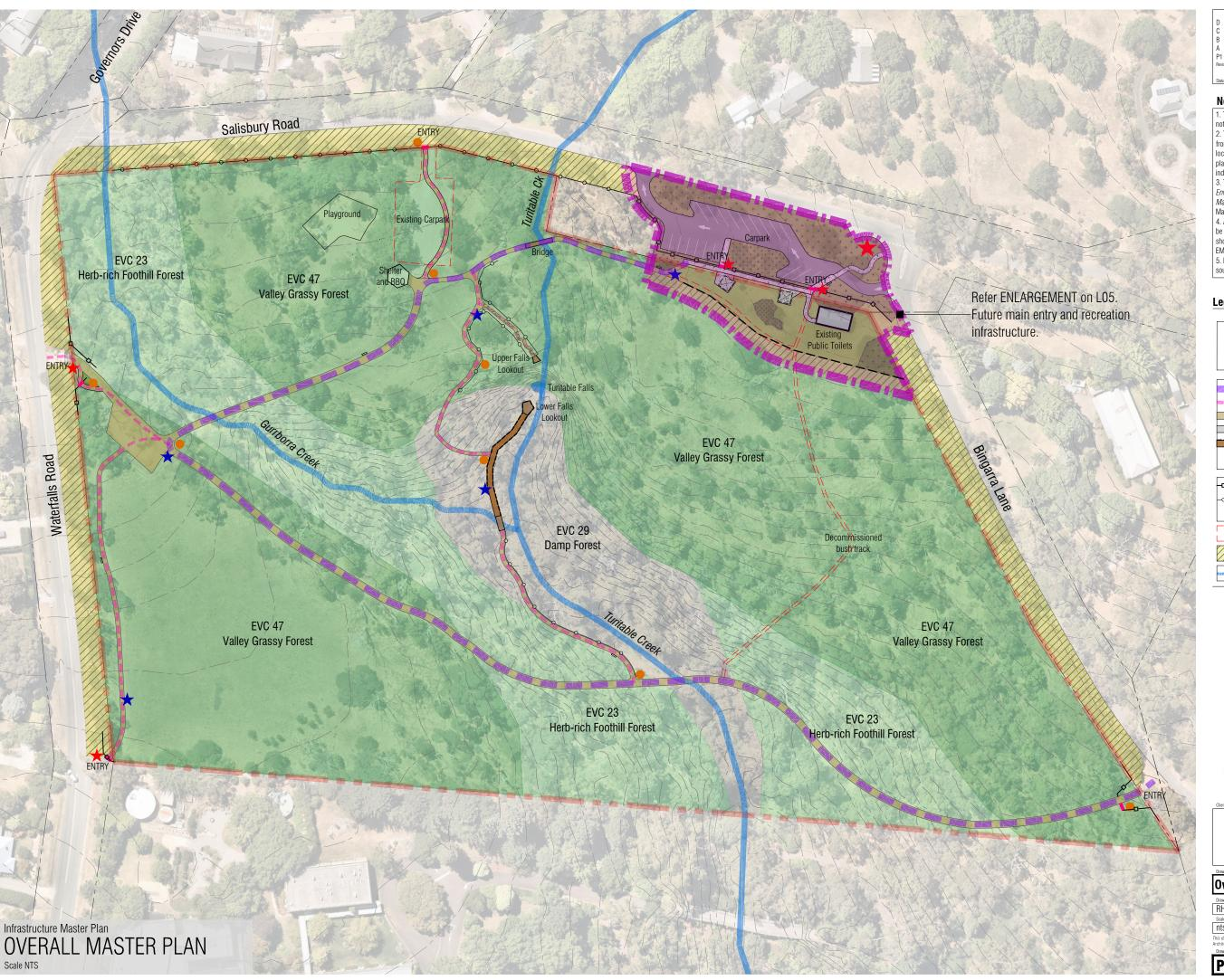
Stanley Park 15 Salisbury Road, Mt Macedon Wurundjeri Woi Wurrung Country

Vision, Contents and Context Plan

Drawn	Approved	Date	Nor		
RH	AD	04.09.2024			
Scale (A1)	Scale	(A3) Sheet	7		
nts	nts	1 of 5	1		
This drawing and design is protected by copyright © PLOT Landscape Architects Pty Ltd					

PLA594-L01

Revision



AD 04.09.24 AD 12.08.24 AD 30.05.24 AD 07.05.24 RH 07.12.23 Initials Date Client Issue - amendment Preliminary Issue - For MRSC Review

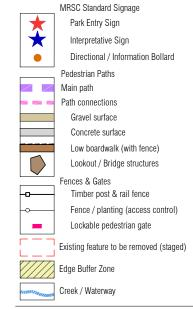
CLIENT ISSUE

Notes

- 1. This drawing is a Master Plan and is conceptual only and not for construction
- 2. This Master Plan is based on aerial photography sourced from Nearmap, GIS data and the EMP (refer below). The location and alignment of paths, water courses, trees, planting and grassed areas and other site features is
- indicative.

 3. This Master Plan should be read in conjunction with the Environmental Management Plan Stanley Park, Mt Macedon (EMP) prepared by GSW Ecological Consulting in May 2023.
- 4. All permits and approvals from relevant Authorities shall be sought and secured prior to any works on site. Works should be in accordance with the recommendations of the
- Implementation of this plan is dependent on funding sought by MRSC and partner agencies.

Legend





Macedon Ranges Shire Council

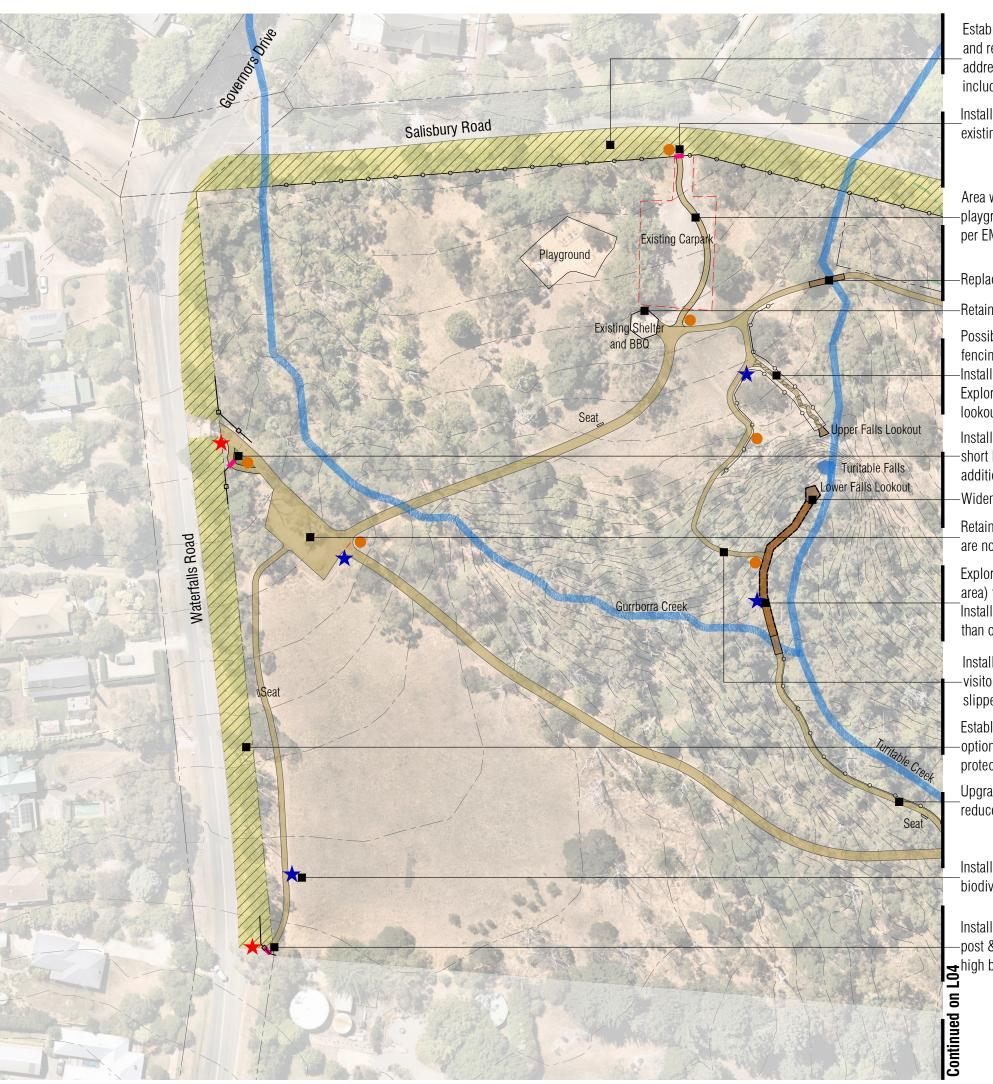
Stanley Park

15 Salisbury Road, Mt Macedon Wurundjeri Woi Wurrung Country

Overall Infrastructure Master Plan

RH	Approved	04.09.2024
Scale (A1)	Scale (A	
nts	nts	2 of 5
This drawing a	nd design is prote	cted by copyright © PLOT Landscape

PLA594-L02



Establish edge buffer maintenance zone including grass slashing and removal of fallen debris to maintain as low fuel zone to address potential fire risks. Explore options to limit access including large logs, prickly shrubs and wildlife friendly fencing.

Install lockable pedestrian gate and new path connection (through existing carpark) once carpark is removed.

Area west of path to be converted to lawn and managed as per--playground and surrounds. Area east of path to be rehabilitated as per EMP 'Western Grassy Slopes'.

-Replace pedestrian bridge due to poor condition of existing bridge.
-Retain existing BBQ.

Possible upgrade of access (rockwork steps & handrail). Install fencing on both sides to limit access (and damage) off the path. Install safety signage (with symbols and multiple languages). Explore possible future fenced, boardwalk access and new falls lookout once replacement is necessary.

Install pedestrian entry gate next to vehicle maintenance gate and short length of timber post & rail fence to define entry. Plant additional shrubs to eliminate unauthorised vehicle access.

-Widened and fenced lower lookout area (low boardwalk).

Retain gravel maintenance area. Remove gates and bollards that are no longer required.

Explore options for low boardwalk (and widened lower lookout area) to limit damage and allow access underneath for fauna. Install fence on boardwalk to eliminate all human access other than on the boardwalk. Install interpretive signage.

Install signage at top and bottom of existing track to provide -visitor access information such as uneven surface / steps and slippery when wet.

Establish edge buffer maintenance zone to reduce fire hazard with options to limit access. Possible mowing guidance markers to protect wildflowers and grasslands.

Upgrade path surface. Possible future fence along creek-side to reduce impact of access on riparian vegetation.

Install interpretive signage to provide information on the biodiversity values of Stanley Park.

Install lockable pedestrian entry gate and short length of timber—post & rail fence to define entry and allow closure of park during high bushfire danger and severe storm events.

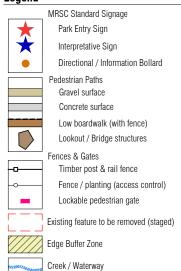
)	Client Issue - amendment	AD	04.09.2
;	Client Issue - amendment	AD	12.08.2
	Client Issue - amendment	AD	30.05.2
	Client Issue	AD	07.05.2
1	Preliminary Issue - For MRSC Review	RH	07.12.2

CLIENT ISSUE

Notes

- This drawing is a Master Plan and is conceptual only and not for construction.
- This Master Plan is based on aerial photography sourced from Nearmap, GIS data and the EMP (refer below). The location and alignment of paths, water courses, trees, planting and grassed areas and other site features is indicative.
- indicative.
 3. This Master Plan should be read in conjunction with the Environmental Management Plan Stanley Park, Mt Macedon (EMP) prepared by GSW Ecological Consulting in May 2023.
- A. All permits and approvals from relevant Authorities shall be sought and secured prior to any works on site. Works should be in accordance with the recommendations of the EMP.
- 5. Implementation of this plan is dependent on funding sought by MRSC and partner agencies.

Legend





Macedon Ranges Shire Council
Stanley Park
15 Salisbury Road, Mt Macedon
Wurundjeri Woi Wurrung Country

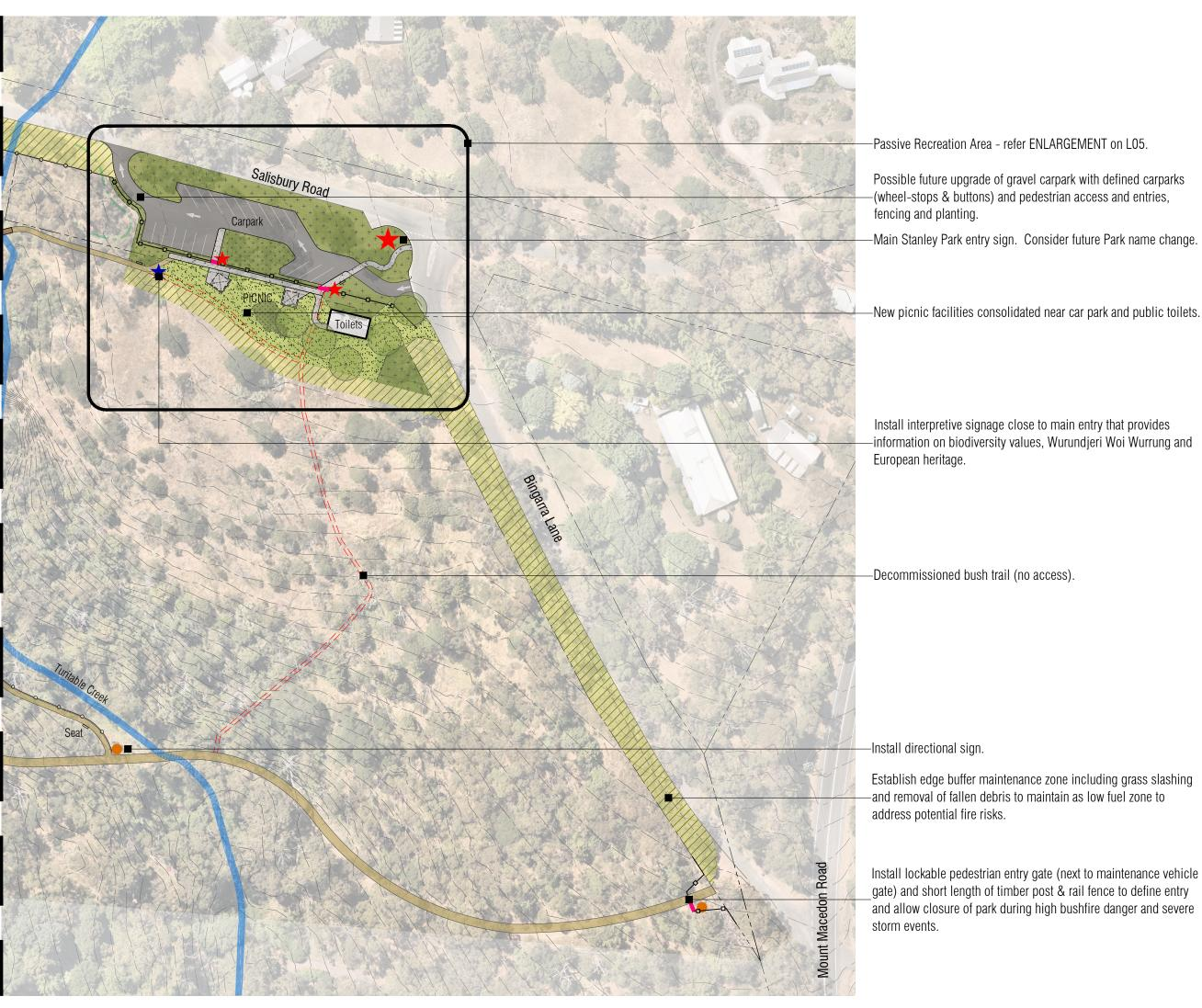
Drawing Title

Stanley Park IMP - West

Drawn	Approved	Date		Nor
RH	AD	04.09	9.2024	
Scale (A1)	Sca	le (A3)	Sheet	1
1:500	1:	1000	3 of 5	I
This drawing and design is protected by copyright @ PLOT Landscape				

PLA594-L03

D



12.08.24 30.05.24 Client Issue - amendment Preliminary Issue - For MRSC Review 07.12.23 **CLIENT ISSUE**

Notes

1. This drawing is a Master Plan and is conceptual only and not for construction

2. This Master Plan is based on aerial photography sourced from Nearmap, GIS data and the EMP (refer below). The location and alignment of paths, water courses, trees, planting and grassed areas and other site features is

indicative.
3. This Master Plan should be read in conjunction with the Environmental Management Plan - Stanley Park, Mt Macedon (EMP) prepared by GSW Ecological Consulting in May 2023.

4. All permits and approvals from relevant Authorities shall be sought and secured prior to any works on site. Works

5. Implementation of this plan is dependent on funding sought by MRSC and partner agencies.

Legend

MRSC Standard Signage Park Entry Sign Interpretative Sign Directional / Information Bollard Pedestrian Paths Gravel surface Concrete surface Low boardwalk (with fence) Lookout / Bridge structures Fences & Gates Timber post & rail fence Safety fence (to control access) Prickly planting / boundary fence Lockable (pedestrian) gate Existing feature to be removed (staged) Edge Buffer Zone Indicative swale Creek / Waterway

Install interpretive signage close to main entry that provides information on biodiversity values, Wurundjeri Woi Wurrung and European heritage.

-Decommissioned bush trail (no access).

-Install directional sign.

Establish edge buffer maintenance zone including grass slashing -and removal of fallen debris to maintain as low fuel zone to address potential fire risks.

Install lockable pedestrian entry gate (next to maintenance vehicle gate) and short length of timber post & rail fence to define entry and allow closure of park during high bushfire danger and severe storm events.



Macedon Ranges Shire Council

Stanley Park 15 Salisbury Road, Mt Macedon Wurundjeri Woi Wurrung Country

Stanley Park IMP - East

Approved Date 04.09.2024 1:500 1:1000 4 of 5

PLA594-L04



Planting of indigenous species across Salisbury Road frontage. Protect existing trees, shrubs & "stags" (where appropriate) within mulched

Defined one-way 90° / 45° carparks and aisles (gravel). Drainage intercepted before entering creek. Timber post and rail fence around carpark with clearly defined pedestrian entries. -Main Stanley Park Sign.

Clearly defined, accessible pedestrian entries -and paths, fence, pedestrian gate (lockable during high bushfire danger) and entry sign.

-Interpretative signage.

Recreation area (picnic) within existing mowed grass area including seats, picnic settings, shelter, drinking fountain and indigenous shade trees. Concept shown is indicative only.

-Possible future refurbishment of public toilets. -Vehicle maintenance access gate.

Consult with Melbourne Water regarding rising groundwater / possible swale for drainage.

-Mowed grass picnic areas.

Low fence or other barrier along edge of defined -picnic area to eliminate access into native vegetation areas and to catch litter.

Slashed edge buffer maintenance zone including -planting and possible swale to capture drainage, weed seeds and litter.

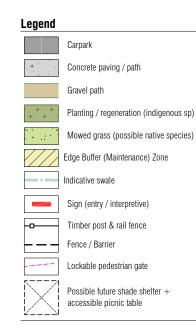
12.08.24 30.05.24 Client Issue - amendment Preliminary Issue - For MRSC Review 07.12.23 **CLIENT ISSUE**

Notes

1. This is an indicative concept for illustration purposes only. All works are subject to funding, project scoping and detailed design 2. This Master Plan is based on aerial photography source

from Nearmap, GIS data and the EMP (refer below). The location of all existing and proposed features are indicative 3. This Master Plan should be read in conjunction with the Environmental Management Plan - Stanley Park, Mt Macedon (EMP) prepared by GSW Ecological Consulting i

4. Implementation of this plan is dependent on funding sought by MRSC and partner agencies.





Indicative Image - Timber Post & Rail Fences (Valley Reserve)

Pedestrian Entry Gate (Bald Hills)



Indicative Image - Low boardwalk (Bald Hills Reserve)



Macedon Ranges Shire Council Stanley Park 15 Salisbury Road, Mt Macedon Wurundjeri Woi Wurrung Country

Enlargement - Recreation Area Concept

Scale (A1) Scale (A3) Sheet 1:200 1:400 5 of 5

PLA594-L05